


Houston | Bay Area Storm Water Flooding Forum Hurricane Harvey Impacts

November 28, 2017



Hurricane Harvey Category 4 hurricane - landfall August 25, 2017 Estimated \$150 to \$180 billion in Harvey damages statewide Damage to structures caused by rainfall, bayou flooding, and release of water from Addicks/Barker reservoirs and San Jacinto River



Hurricane Harvey Rainfall

- 51.88 inches of rain recorded by a gauge near Mont Belvieu, according to the National Weather Service
- 49.77 inches before Harvey, this was the highest annual rainfall recorded at Bush Intercontinental Airport
- 16.07 inches August 27, 2017, wettest day on record in Houston; August 26 experienced 8.37 inches, making it the fifth wettest, according to the National Weather Service

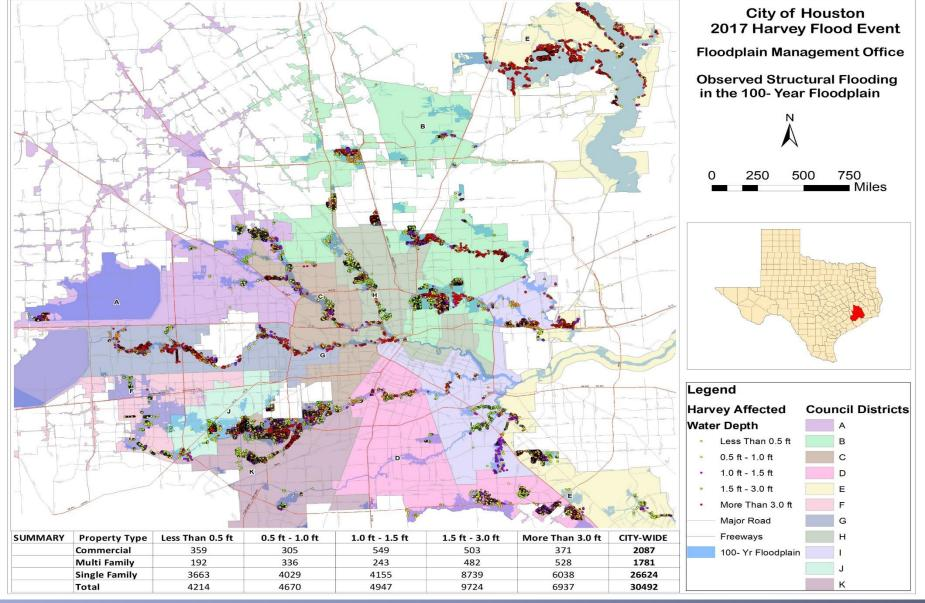


Hurricane Harvey Impacts

- 126,000 housing units affected
- 192,000 FEMA individual assistance
- \$2.4 billion damaged city facilities and infrastructure

- 2,500 roadway miles inundated
- 650,000 HPD overtime hours
- 1.2 million cubic yards debris







Federal Disaster Relief

- Federal funding \$15 billion initial installment
- \$35 billion relief bill signed into law October 26
- Third supplemental expected

City of Houston initial requests:

- Residential hazard mitigation/housing assistance -\$13.5 billion
- Local drainage infrastructure projects \$5 billion
- Smart city technology and green infrastructure \$1.7 billion
- Infrastructure consolidation \$10 billion



Hurricane Harvey Response

Immediate priorities

- Debris removal second pass to be completed December 2017
- Housing RFP out for housing program manager
- RFPs will follow for home repair and case management

Longer-term priorities

 \$74 billion in identified recovery, resilience, and mitigation projects (includes \$25 billion HCFCD, \$12 billion coastal spine protection, \$37 billion city projects)




Mitigation Strategies

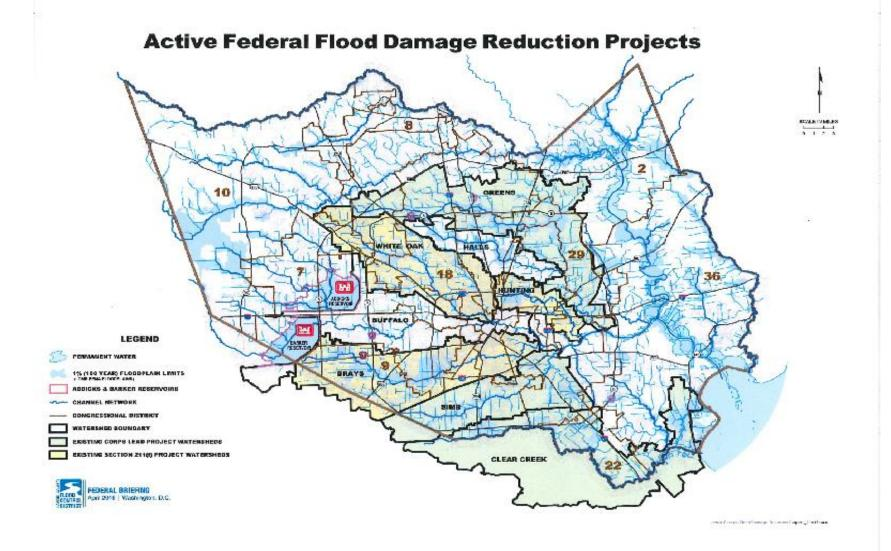
Neighborhood-by-neighborhood approach

Structural Project

Acquisition

Elevation or Mitigation Reconstruction







Resilience Efforts

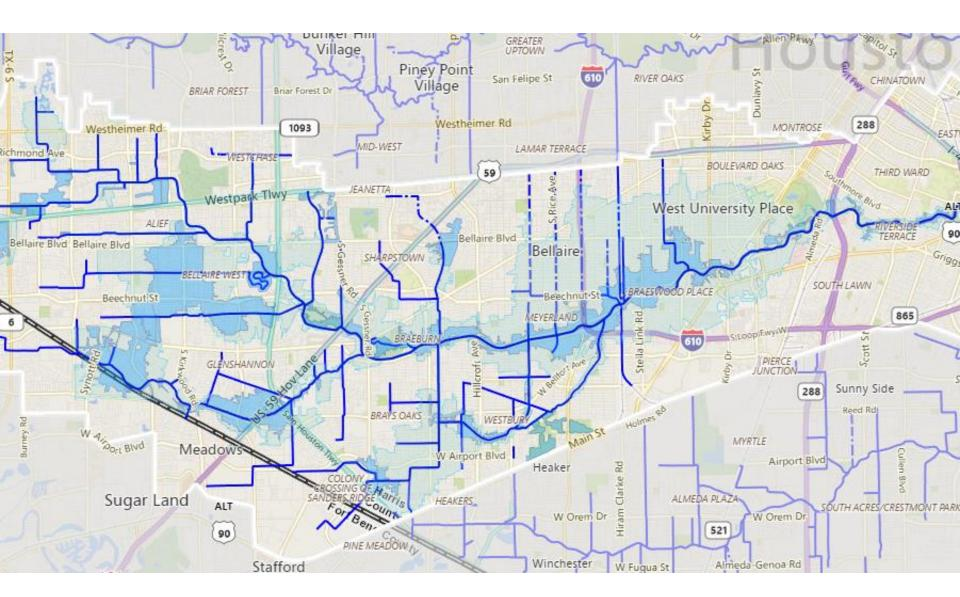
- Integrate stormwater management into Lake Houston
- Increase capacity of Buffalo Bayou downstream of reservoirs
- Protect critical water and sewer plant facilities



Resilience Efforts

- Reevaluate need to update regulatory floodplain
- Develop in-city watershed detention plan
- Reevaluate detention criteria and floodplain ordinance
- Map risk areas post-federal projects for buyout opportunities or structural alternatives
- Explore opportunities for redevelopment of high-risk areas







Beyond the Federal Projects

Resilience Efforts

- Determine non-riverine flood zones
- Develop citywide detention plan for future mitigation
- Develop potential service area impact fee
- Advance green infrastructure program



Contact Us

Stephen Costello stephen.costello@houstontx.gov 832-393-0811

Sallie Alcorn sallie.alcorn@houstontx.gov 832-393-1123

